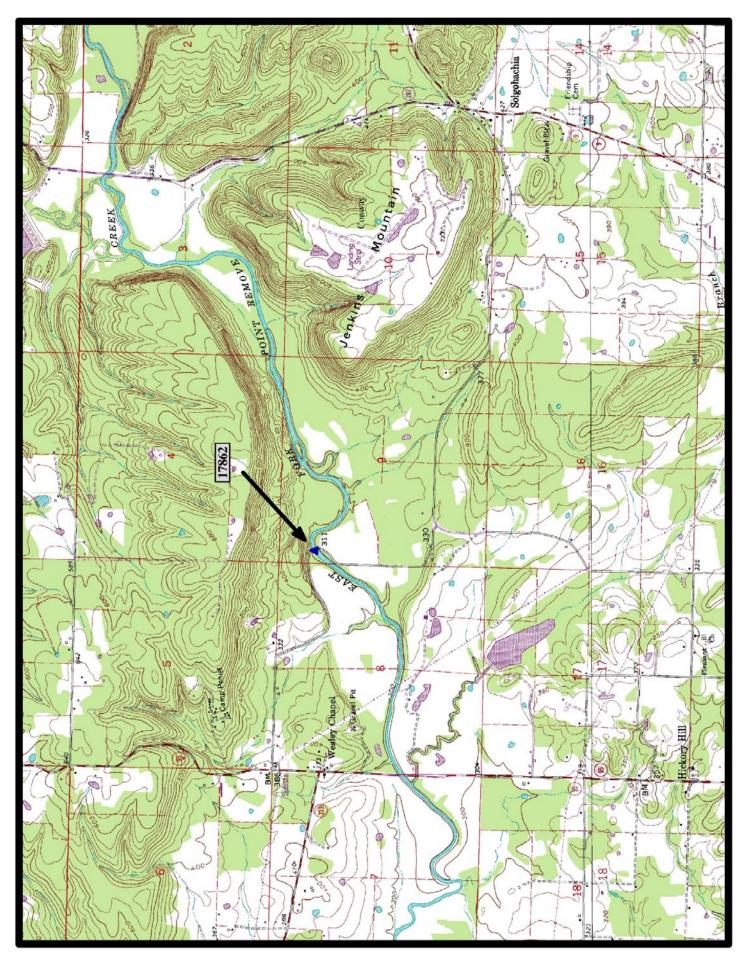


## HISTORIC BRIDGE #17862 COUNTY ROAD 67 CONWAY COUNTY PRATT THRU TRUSS CROSSES - EAST FORK POINT REMOVE CREEK DATE OF CONSTRUCTION – 1890 BUILDER - WROUGHT IRON BRIDGE COMPANY, CANTON, OH HISTORIC BRIDGE INVENTORY DATE - 2005 SHPO NUMBER – CN0322 HAER NUMBER – AR-64 DATE LISTED ON NATIONAL REGISTER - 5/26/2004 LAT./LONG. 35:16:09.89, -92:42:47.92



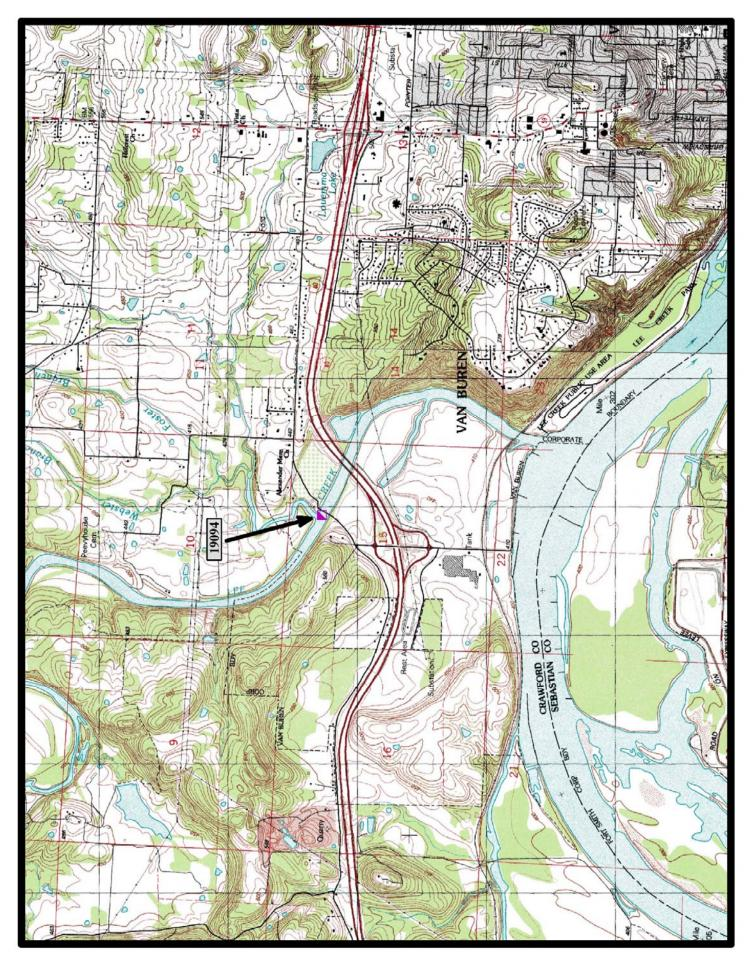
Solgohachia 7.5 min. Quad

4



PRESERVED HISTORIC BRIDGE #19094 BYPASSED SECTION OF WEST RENA ROAD CRAWFORD COUNTY PRATT THRU TRUSS CROSSES - LEE CREEK DATE OF CONSTRUCTION – 1930 BUILDER - UNKNOWN HISTORIC BRIDGE INVENTORY DATE - 2005 SHPO NUMBER – HAER NUMBER -DATE LISTED ON NATIONAL REGISTER -

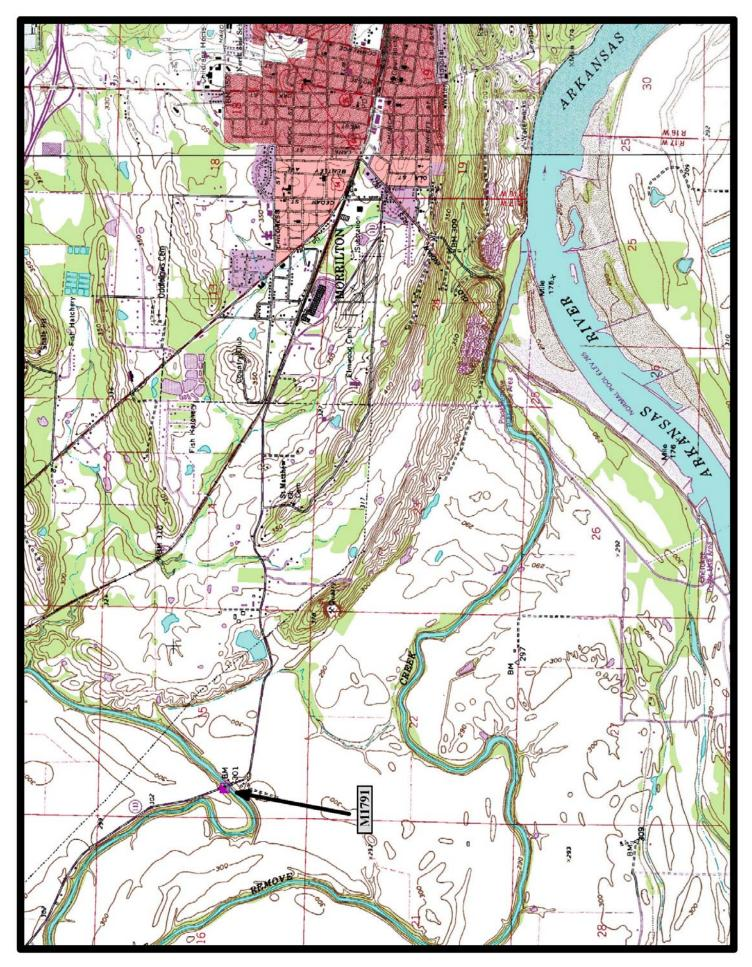
LAT./LONG. 35:27:52.93, -94:23:21.31



Fort Smith 7.5 min. Quad



PRESERVED HISTORIC BRIDGE #M1791 REPLACED SECTION OF STATE HIGHWAY 113 CONWAY COUNTY PRATT THRU TRUSS CROSSES - POINT REMOVE CREEK DATE OF CONSTRUCTION – 1926 BUILDER - VIRGINIA BRIDGE & IRON COMPANY OF TENN., ROANOKE, VA HISTORIC BRIDGE INVENTORY DATE - 2005 SHPO NUMBER – CN0345 HAER NUMBER -DATE LISTED ON NATIONAL REGISTER -LAT./LONG. 35:09:47.12, -92:48:13.42

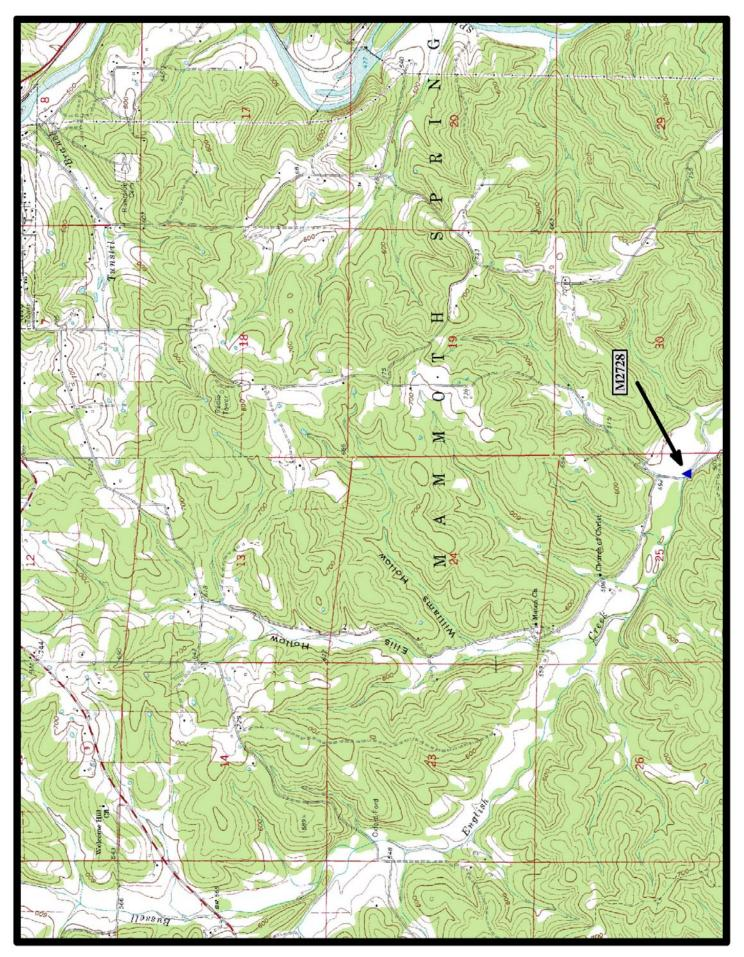


Morrilton West 7.5 min. Quad



## HISTORIC BRIDGE #M2728 STATE HIGHWAY 289 FULTON COUNTY PRATT THRU TRUSS

CROSSES - ENGLISH CREEK DATE OF CONSTRUCTION – 1929 BUILDER - VIRGINIA BRIDGE AND IRON COMPANY, ROANOKE, VA HISTORIC BRIDGE INVENTORY DATE - 2010 SHPO NUMBER – FU0084 HAER NUMBER -DATE LISTED ON NATIONAL REGISTER -LAT./LONG. 36:26:41.26, -91:34:01.19

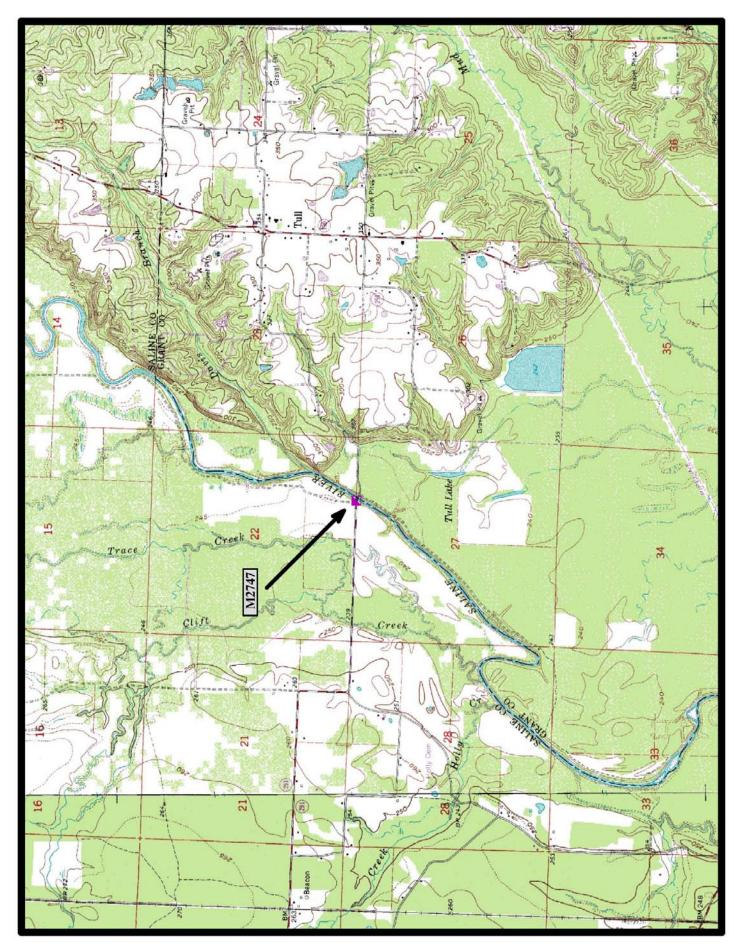


Mammoth Springs 7.5 min. Quad

4



PRESERVED HISTORIC BRIDGE #M2747 BYPASSED SECTION OF COUNTY ROAD 5 SALINE COUNTY PRATT THRU TRUSS CROSSES - SALINE RIVER DATE OF CONSTRUCTION – 1916 BUILDER - BOARDMAN COMPANY, OKLAHOMA CITY, OK HISTORIC BRIDGE INVENTORY DATE - 2005 SHPO NUMBER – SA0131 HAER NUMBER - AR-77 DATE LISTED ON NATIONAL REGISTER -LAT./LONG. 34:26:28.57, -92:35:59.35



Tull 7.5 min. Quad